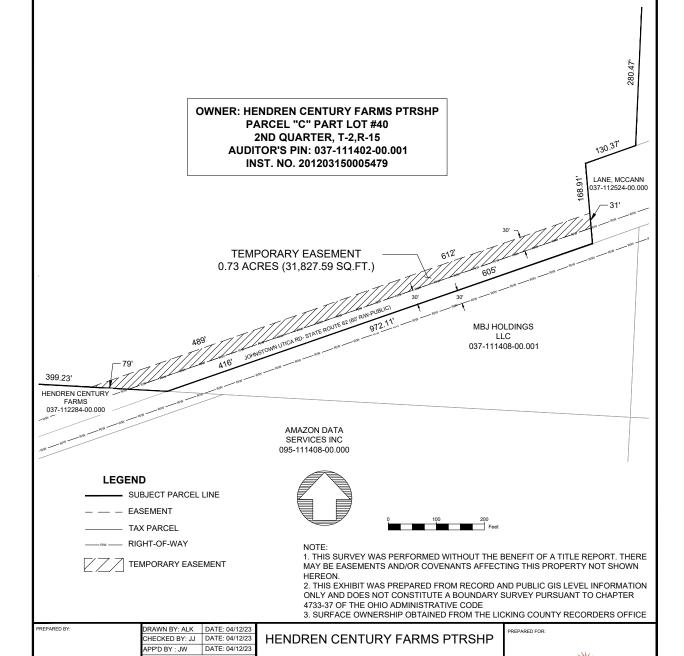
EXHIBIT 'A'

TEMPORARY FASEMENT COLUMBIA GAS (NISOURCE) HENDREN CENTURY FARMS PTRSHP PARCEL "C" PART LOT #40 2ND QUARTER, T-2, R-15 AUDITOR'S PIN 037-111402-00.001

INS. NO. 201203150005479



LOCATION MAP (NTS)





TEMP. EASEMENT= 31,827.59 SQ. FT. 0.73 ACRES

TOTALS

HENDREN CENTURY FARMS PTRSHP

PARCEL "C" PART LOT #40 2ND QUARTER, T-2,R-15 JERSEY TOWNSHIP, LICKING COUNTY, OHIO

EXHIBIT 'A' COLUMBIA GAS OF OHIO



401 N Front Street,Suite 380 Columbus, OH 43215

EXHIBIT 'A'

TEMPORARY EASEMENT COLUMBIA GAS (NISOURCE)
HENDREN CENTURY FARMS PTNSHP AUDITOR'S PIN 037-111402-00.002 PARCEL "D", PART LOT #40, 2ND QUARTER, T-2,R-15 JERSEY TOWNSHIP, LICKING COUNTY, OHIO



LOCATION MAP (NTS)

HENDREN CENTURY FARMS 037-111402.00.000




EXHIBIT 'A' COLUMBIA GAS OF OHIO

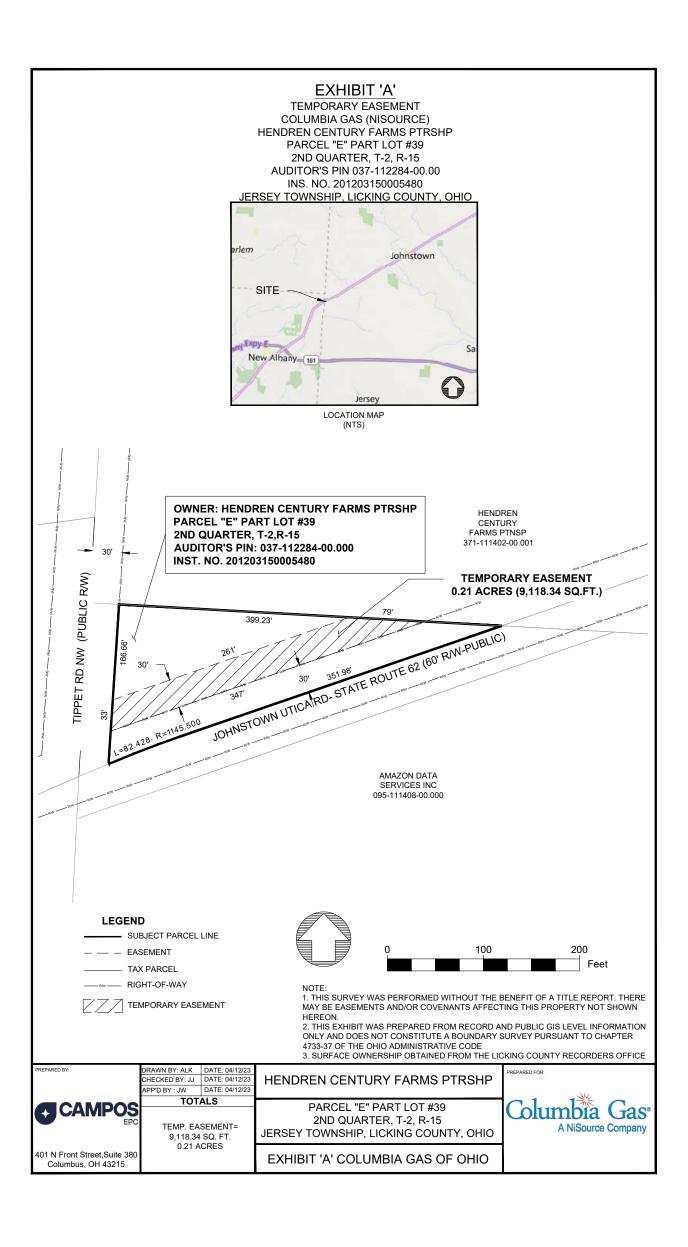


EXHIBIT 'A'

TEMPORARY FASEMENT COLUMBIA GAS (NISOURCE) LANE NANCY L & MCCANN CAREN AUDITOR'S PIN 037-112524-00.000 INS. NO. 200712130031701 JERSEY TOWNSHIP, LICKING COUNTY, OHIO



LOCATION MAP (NTS)



LEGEND


SUBJECT PARCEL LINE

- - EASEMENT

TAX PARCEL

_-RW ___ RIGHT-OF-WAY TEMPORARY EASEMENT





NOTE:

1. THIS SURVEY WAS PERFORMED WITHOUT THE BENEFIT OF A TITLE REPORT. THERE MAY BE EASEMENTS AND/OR COVENANTS AFFECTING THIS PROPERTY NOT SHOWN

**CERTAIN OF THE PROPERTY NOT SHOWN

**CERTAIN

MAY BE EASEMENTS AND/OR COVENANTS AFFECTING THIS PROPERTY NOT SHOWN HEREON.

2. THIS EXHIBIT WAS PREPARED FROM RECORD AND PUBLIC GIS LEVEL INFORMATION ONLY AND DOES NOT CONSTITUTE A BOUNDARY SURVEY PURSUANT TO CHAPTER 4733-37 OF THE OHIO ADMINISTRATIVE CODE

3. SURFACE OWNERSHIP OBTAINED FROM THE LICKING COUNTY RECORDERS OFFICE

CAMPOSEPC

RAWN BY: ALK DATE: 5/17/23 HECKED BY: JJ DATE: 5/17/23 PP'D BY: JW DATE: 5/17/23 TOTALS

LANE NANCY L & MCCANN CAREN

AUDITOR'S PIN 037-112524-00.000 INS. NO. 200712130031701 JERSEY TOWNSHIP, LICKING COUNTY, OHIO

EXHIBIT 'A' COLUMBIA GAS OF OHIO



401 N Front Street, Suite 380 Columbus, OH 43215

TEMP. EASEMENT= 14,761.58 SQ. FT. 0.34 ACRES

